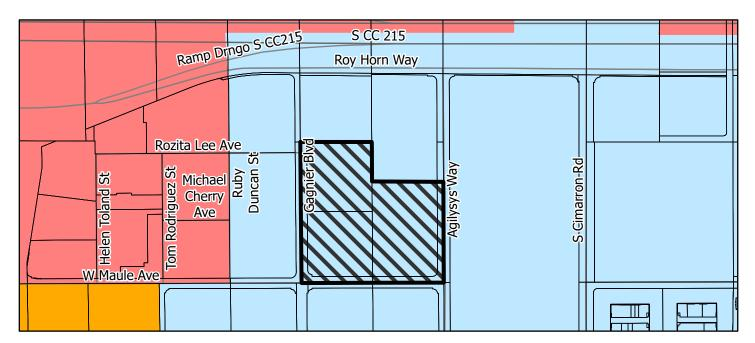
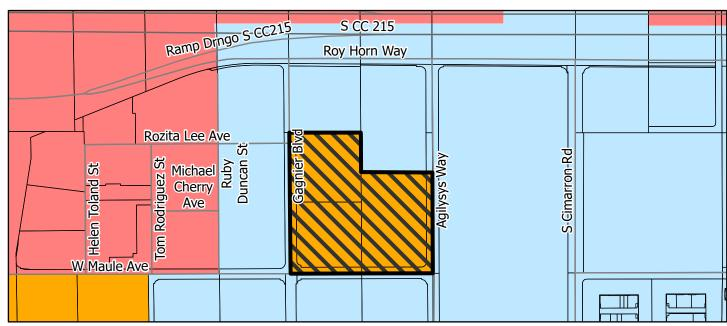



Planned Land Use Amendment PA-24-700029



Current



Requested



Commercial and Mixed Use Neighborhood Commercial (NC) Corridor Mixed-Use (CM) Entertainment Mixed-Use (EM) Other Agriculture (AG) Open Lands (OL) Public Use (PU)

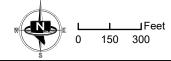
Major Projects (MP)

Planning Areas

Spring Valley Clark County, Nevada

Note: Categories denoted in the legend may not apply to the presented area.





Map created on: October 15, 2024

This information is for display purposes only. No liability is assumed as to the accuracy of the data delineated hereon.

